
Proposed Cottage Build 328 Trotter-Oitment Road Lot 10, Concession 10 Shoreline Part 1-45R15944 Township of North Kawartha

Presentation to the Crowe Valley Conservation Authority By Kevin M. Duguay MCIP, RPP

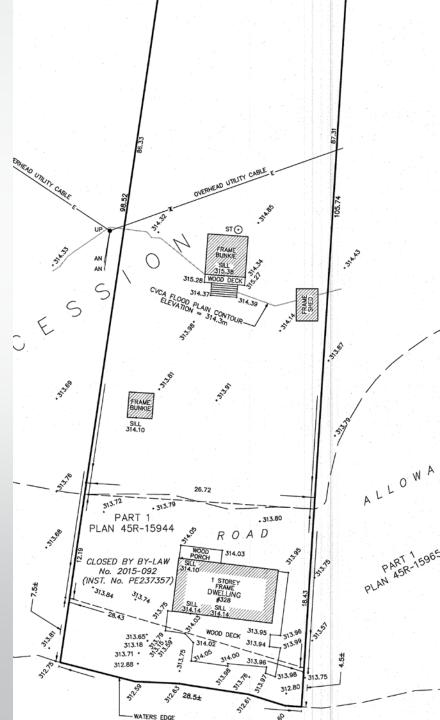






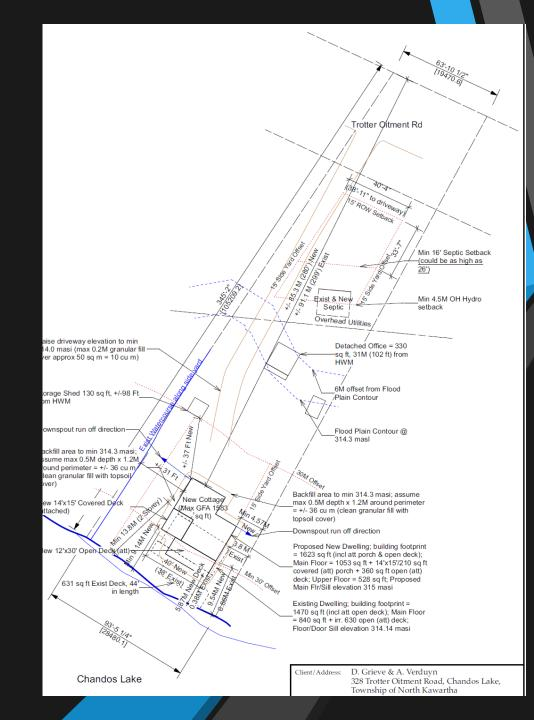
(Source: County of Peterborough Website, March 2023

Existing Site

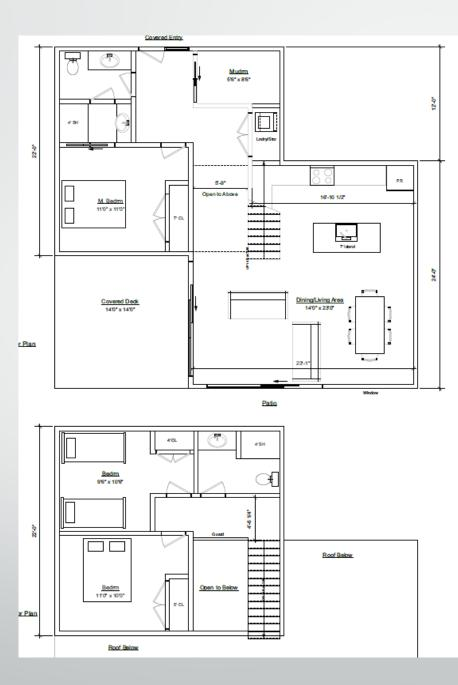


The Cottage Build - Plans





The Build









Cabinetry below Stairs



Gross Floor Area Totals: Main Floor = 1005 sq ft Loft Space = 530 sq ft Total = 1535 sq ft

Preliminary Main Cottage Layout 2





Existing cottage

Rear of existing cottage



Setback to the water from cottage Shoreline of property – Chandos Lake



Easterly side of cottage to property line

Existing accessory structures



Rear of property

Rear of property



View of property from rear

Accessory structures at rear of property

Overview – Chandos Lake Flood Elevation Measurement



Summary

 The ZBLA Application as approved by the Township Council represents good planning.

The Chandos Lake flood elevation/measure is not currently mapped, nor subject of proper engineering verification.

•The proposed redevelopment of the property improves the built form relationship of the property with Chandos Lake (natural setting).

The flood risk, exists, albeit based upon a theoretical model only.

The Authority failed to ensure a timely response to the Notice of Application- Public Meeting.

The proposed development is reasonable and appropriate for the property and should be granted building permits

Questions?

Kevin M. Duguay MCIP, RPP | <u>kevin@kmdplanning.com</u> | 705-931-0975



